

Geography: Place

## **KEY FACTS**

2,881

**Population** 



1,152

Household

39.8

Median Age

\$55,023

Median Disposable Income

## **EDUCATION**

2.7%

No High School Diploma



28.2%

High School Graduate



35.9%

Some College/

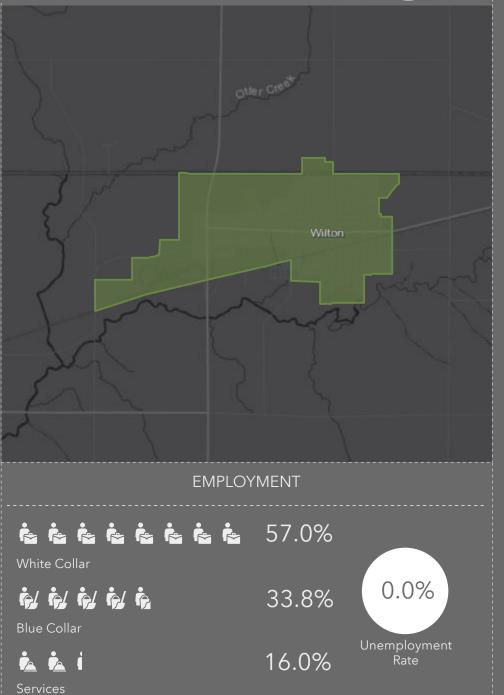
Associate's Degree



33.2%
Bachelor's/Grad/

Prof Degree

## \$64,261 \$38,360 \$171,789 Per Capita Income Median Net Worth 35000-4999 25000-34999 20 40 60 80 100 120 140 160 180 200 220 240 260 HOUSEHOLD INCOME




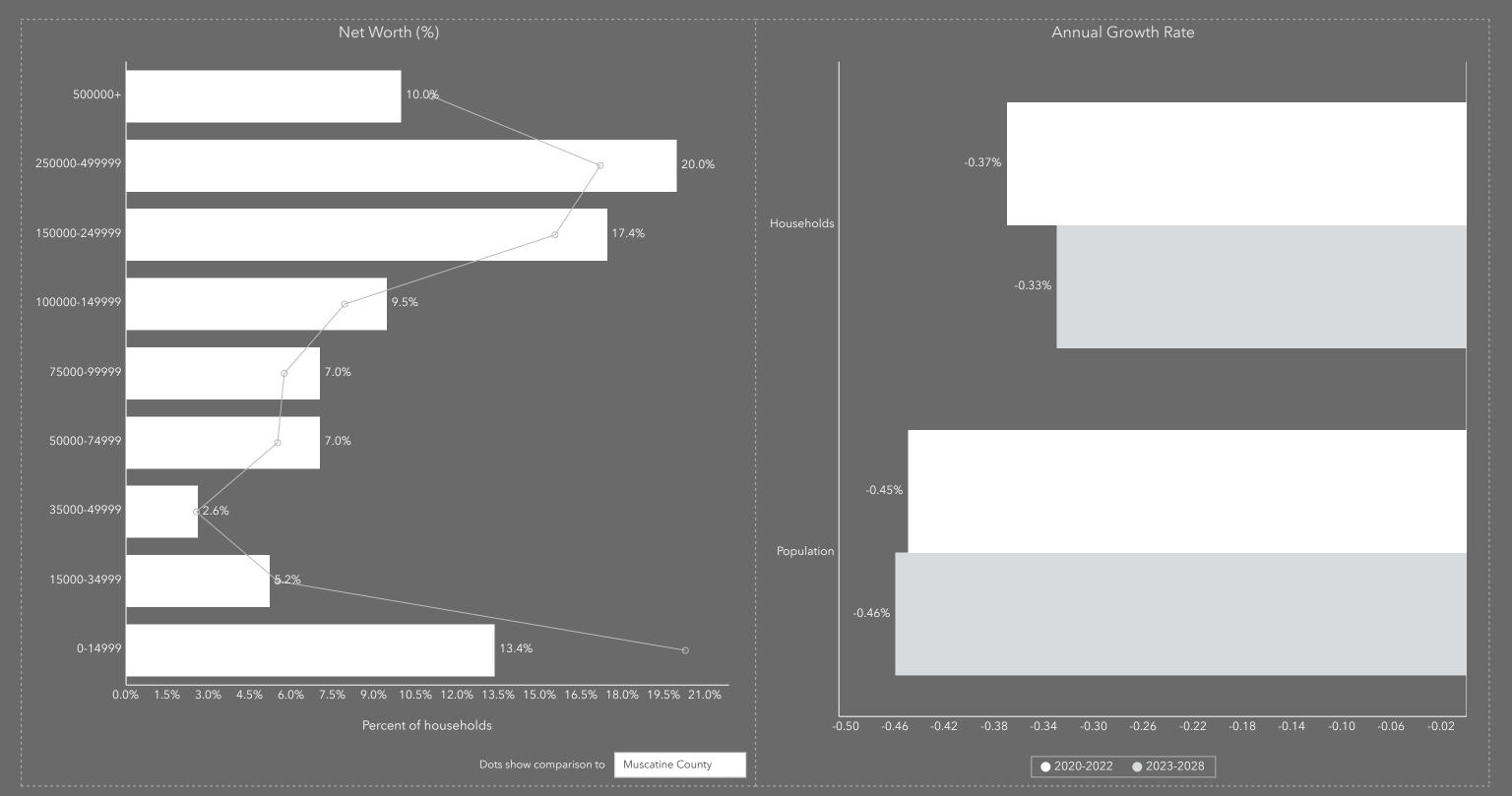
esri


## 2023 Households By Income (Esri)

The largest group: \$50,000 - \$74,999 (23.7%) The smallest group: \$15.000 - \$24.999 (3.8%)

Indicator ▲	Value	Diff
<\$15,000	4.2%	-5.6%
\$15,000 - \$24,999	3.8%	-2.3%
\$25,000 - \$34,999	14.1%	+5.6%
\$35,000 - \$49,999	12.0%	-0.8%
\$50,000 - \$74,999	23.7%	+6.4%
\$75,000 - \$99,999	13.1%	-2.9%
\$100,000 - \$149,999	11.5%	-6.0%
\$150,000 - \$199,999	10.8%	+3.2%
\$200,000+	6.9%	+2.6%







The largest group: 2023 Males Age 30-34

The smallest group: 2023 Males Age 85+ Average Household Size

for this area

2.45 which is less than the average for United States

Area	Value <b>▼</b>	0.00	4.00
United States	2.53		
Muscatine County	2.50		
This area	2.45		
lowa	2.39		

Muscatine County

